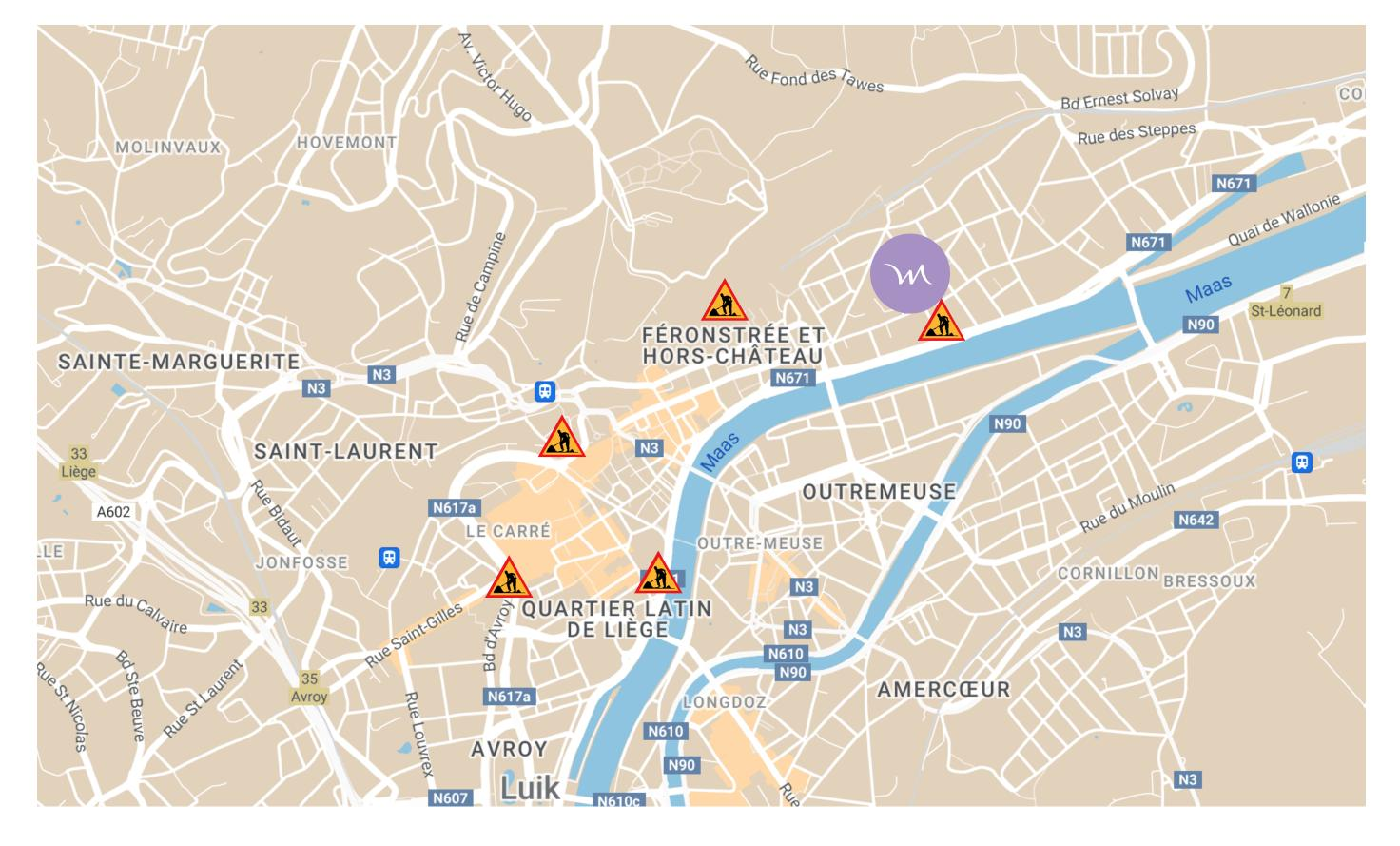
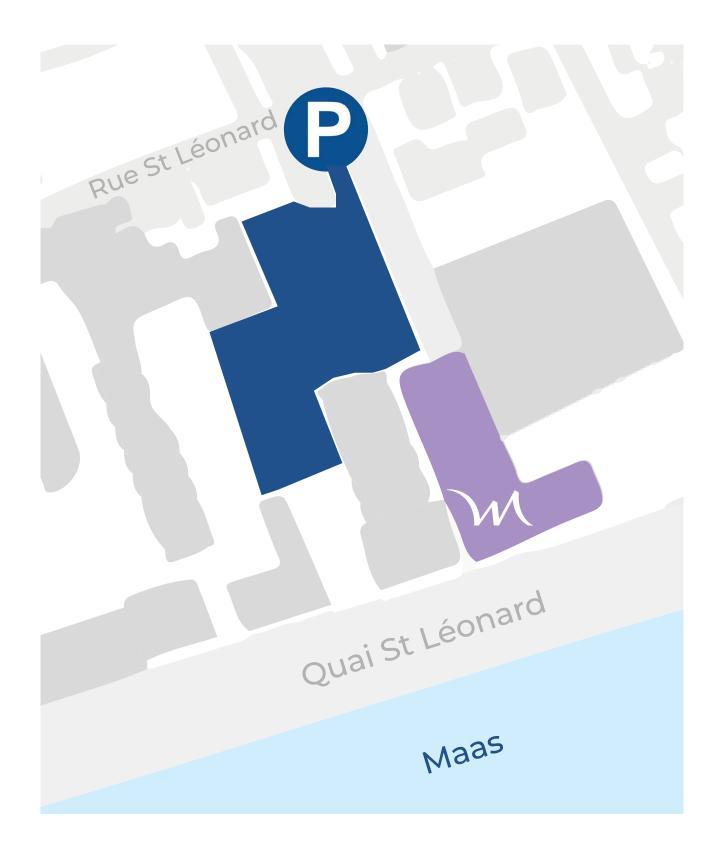
Most efficient way to get to Mercure Liège City Centre

Avoid road works and navigate to the parking on the back side of the hotel:





How to get there by car?

Start with entering the correct address into your GPS: The parking of the hotel is located on <u>Rue Saint Léonard</u> <u>182, 4000 Liège</u>. You can easily find the back entrance of the hotel there. Avoid Quai Saint Léonard, located at the front of the hotel. Avoid the area mentioned in the image above.

Parking and electric charging

Secure private parking with electric charging stations and direct access to the hotel, upon availability.

Public transport

We have a bus stop (place des Déportés) next to the hotel, with direct connection to the city centre. The main train station is 10 min. from the hotel.

Airport

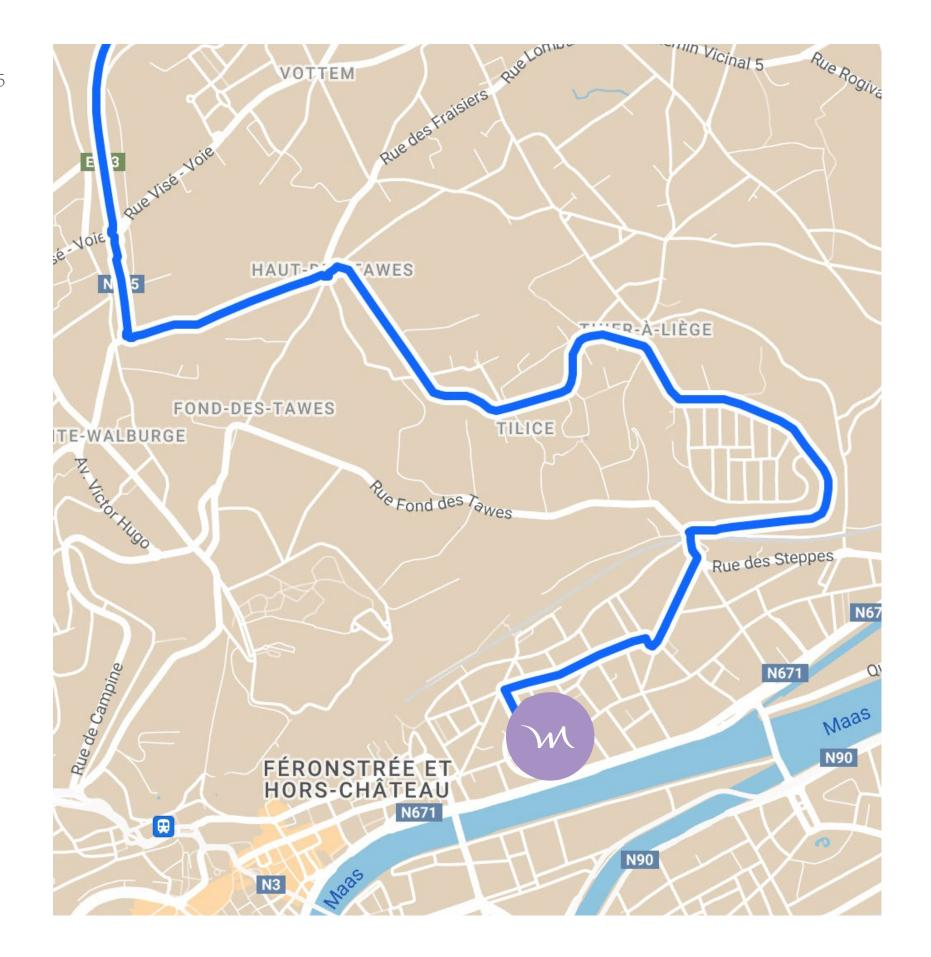
The international airport (Brussels) is located 1h from the hotel and Maastricht Airport is only 30 min. away.

Recommended route in detail

If you're coming from the highway E40-E42 in the direction of Aachen, **TAKE EXIT 34 'VOTTEM'**. From there it only takes 15 min to get to the hotel.

600 M Join the E313

400 M At the roundabout, take the 3rd exit



800 M At the roundabout, continue straight on Avenue Hector Denis

1,4 KM Turn slight right to continue on Avenue Hector Denis

230 M Avenue Hector Denis turns right and becomes Avenue Ernest Solvay

220 M Turn left onto Street Charles Gothier

450 M Con tinue on Street Charles Horion

120 M Continue on Avenue Ernest Solvay

750 M Turn left on Street Des Steppes and turn right on street Bonne Nouvelle

350 M Turn right on Street Du Ruisseau

48 M Turn left on Street Lamarck

450 M Continue on Jonruelle

83 M Turn left on Street Rue Chéri

240 M RUE SAINT LEONARD 182, LIEGE

